

# **Marine Life Protection Act**

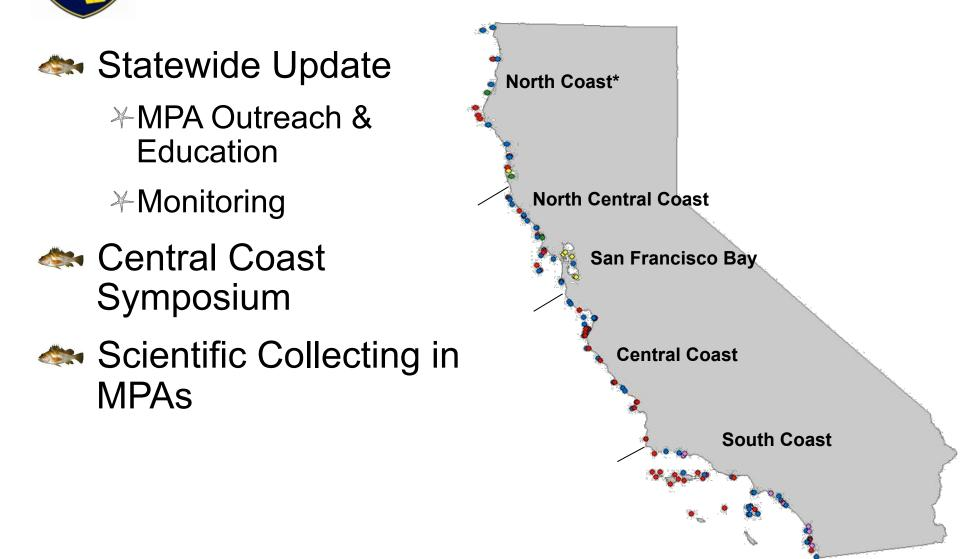
# Update

### Monterey Bay National Marine Sanctuary Advisory Council Meeting

October 18, 2012 Cambria, CA Christine Pattison California Department of Fish and Game

# **Overview**

CALIFOR





# Informing the PublicWebsite - old & new







Informing the Public
⊁Regional MPA
guides



**And The Public** 

CALIFOR

- - Creating an Inventory
- \*Department name change







### Partnership updates:

- MPA Watch DFG Partnerships Workgroup
- Monterey Bay Sanctuary Foundation -MOU pending

### DFG Marine Region:

### New MPA Outreach Coordination Project

- >> Outreach product review
- Partnership coordination
- Outreach product development

### Under Development:

- \* Long-term statewide strategy

### CALIFORNIA DEPARTMENT OF FISH&GAME


# **Central Coast Outreach Update**

### **ARAFT** Guide to SAC

Please provide suggestions for improvements of landmark locations & descriptions.

### Guide to the Central California MPAs - revised & updated

- Satellite imagery replaces nautical chart
- Shoreline boundary images added



boundaries & landmarks



# **Central Coast Outreach Update**

Data Updates & Improvements

- Improved mapping technology:
  - Scale in 2005: 1:24,000

Scale in 2012: 1:1,000

- \* "Mean high tide line" more accurately mapped for coastal shoreline and estuary boundaries
- Houndaries not changed; just more accurately imaged



Guide to the Central California MPAs - October 2012

### farine Reserve

Big Creek State Marine Reserve Boundary and Regulations from California Code of Regulations Title 14, Section 632 subsection (b)()

#### Boundary:

(A) This area is bounded by the mean high tide line, and straight lines connecting the following points in the order listed except where noted:

36° 07.20' N. lat. 121° 38.00' W. long. 36° 07.20' N. lat. 121° 39.00' W. long. 36° 05.20' N. lat. 121° 38.00' W. long. 36° 05.20' N. lat. 121° 41.25' W. long. three nautical mile offshore boundary to 36° 02.65' N. lat. 121° 39.70' W. long. 36° 02.65' N. lat. 121° 35.13' W. long.

#### Permitted/Prohibited Uses:

(B) Take of all living marine resources is prohibited.
(C) Except as pursuant to Federal law or emergency caused by hazardous weather, it is unlawful to anchor or moor a vessel in waters shallower than 10 fathoms in the Big Creek State Marine Reserve.





### CALIFORNIA DEPARTMENT OF FISH&GAME

# **Cambria MPA Dual Designation**

Cambria MPA has two overlapping MPA designations:

- State Marine Conservation Area in 2007 by the Fish and Game Commission; and
- State Marine Park in 2010 by the California State Park and Recreation Commission
- Consistency on maps is needed to display both designations.

### Version - Draft Guide:



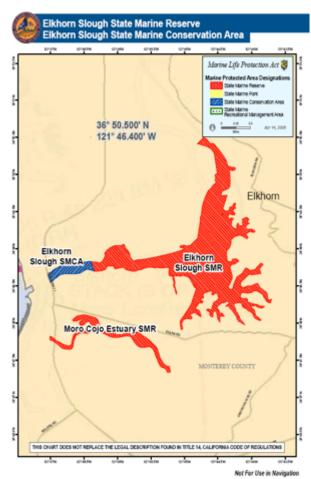
### Proposed display:





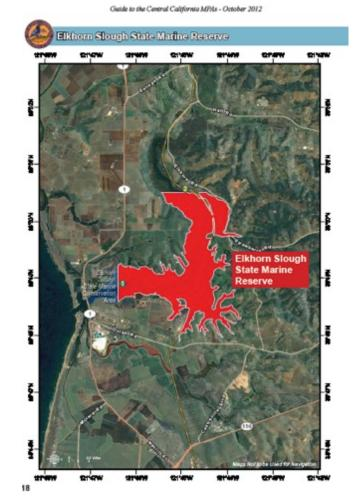
# **Elkhorn Slough Improved Mapping**

### Old Version



Guide to the Central California MPAz - April 2012

### **New Version**

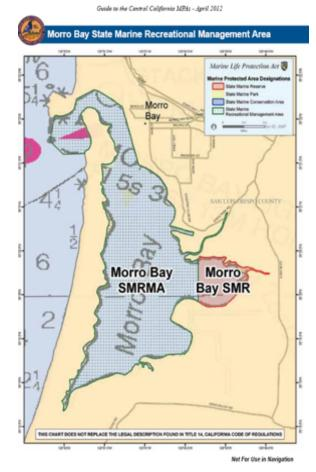




# **Morro Bay Improved Mapping**

**Old Version** 

### **New Version**





### CALIFORNIA DEPARTMENT OF FISH&GAME

# **MPA Monitoring - Update**

### **Monitoring Plans -** Ecosystem focus

- \* Central Coast Monitoring results to be released in 2013
- \* North Central Coast baseline near completion
- >> South Coast Collecting data
- North Coast Planning in progress;
   Request for Proposal expected in early 2013





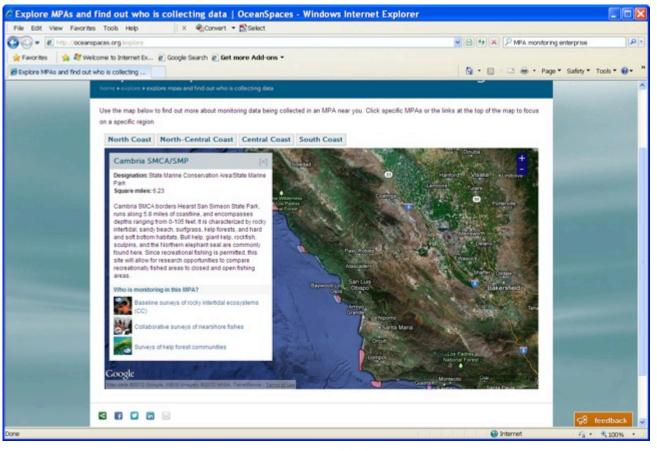
## **MPA Monitoring - Online**

**New MPA monitoring site:** 

CALIFOR

ISH&GAN









# **Central Coast MPA Symposium**

5 year anniversary: 2007-2012

CALIFOR

State of California Central Coast symposium Feb 28 - Mar 1, 2013 in Monterey

>> Submitted abstracts under review

- Fish and Game Commission to consider results at Fall 2013 meeting









DFG is working with Ocean Science Trust's Science Advisory Team

- Developing a Risk Assessment Tool to evaluate:
  - Ecological risk of scientific take in a MPA

Cumulative effects from research, educational, and/or restoration projects in a MPA

DFG will use this tool to help make decisions on issuing Scientific Collecting Permits in individual MPAs







# www.dfg.ca.gov/MLPA

### for maps, guides, MarineBIOS, MPA Mobile

or

Email: MLPAComments@dfg.ca.gov

Christine Pattison CPattison@dfg.ca.gov